(i) Finance Act 1910 working plans

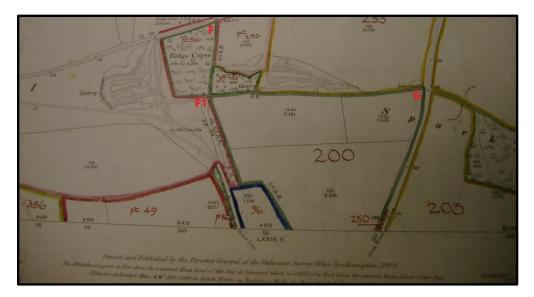
Source: Reproduced by kind permission of the South West Heritage Trust Reference: SHC DD/IR/OS/74/7 and SHC DD/IR/B/27/1




Map sheet 74-7 covering the application route with red letters F, F1 and G added to mark the route.

(ii) Finance Act 1910 record plans and field books


Source: National Archives (extract) Reference: IR 128/9/905 and IR 58/5381 & 5383



Extract from map sheet 74-7 showing part of application route 859 and application route 851. Red letters added for reference.



Extract from the field book for hereditament 86



Extract from the field book for hereditament 200